GeC

M. Weigelt, A. Jäggi, U. Meyer, D. Arnold, A. Grahsl, T. Mayer-Gürr, N. Zehentner, H. Steffen, M.J. Tourian, Ch. Dahle, F. Flechtner, K. Sośnica, B. Devaraju, B. D. Vishwakarma, N. Sneeuw

Motivation

Due to the decommissioning of GRACE before the launch of GRACE-Follow On a data gap of at least 12 month occurs. The data gap should be bridged in order to:

- have a consistent long term time series,
- allow the connection of GRACE and GRACE-Follow On time series and cross-validate GRACE and GRACE-Follow On.

We propose a combination of high-low satellite-to-satellite tracking and satellite laser ranging.

## **HL-SST - Processing**

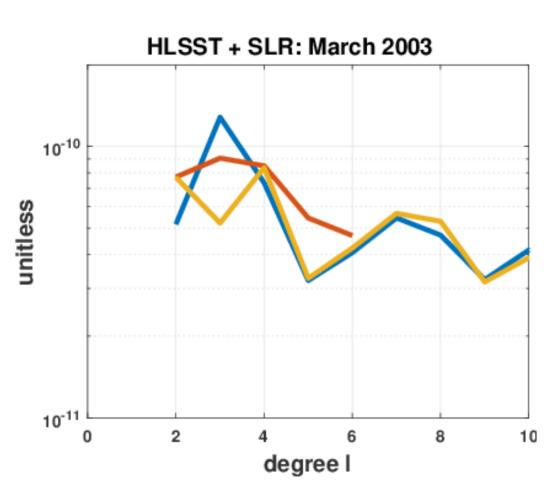
- Kinematic orbits provided by AIUB and IfG for 27 satellites: Grace A/B, CHAMP, GOCE, Swarm A-C, Cosmic 1-6, TerraSARX, TandemX, Jason 1-3, Sentinel 1 A/B, 2A, 3A, SAC-C, CNOFS, Kompsat5, MetOpA, MetOpB
- Acceleration approach with accelerometer data used if available
- Empirical stochastic error modelling based on residuals
- No regularization and no a priori model / information

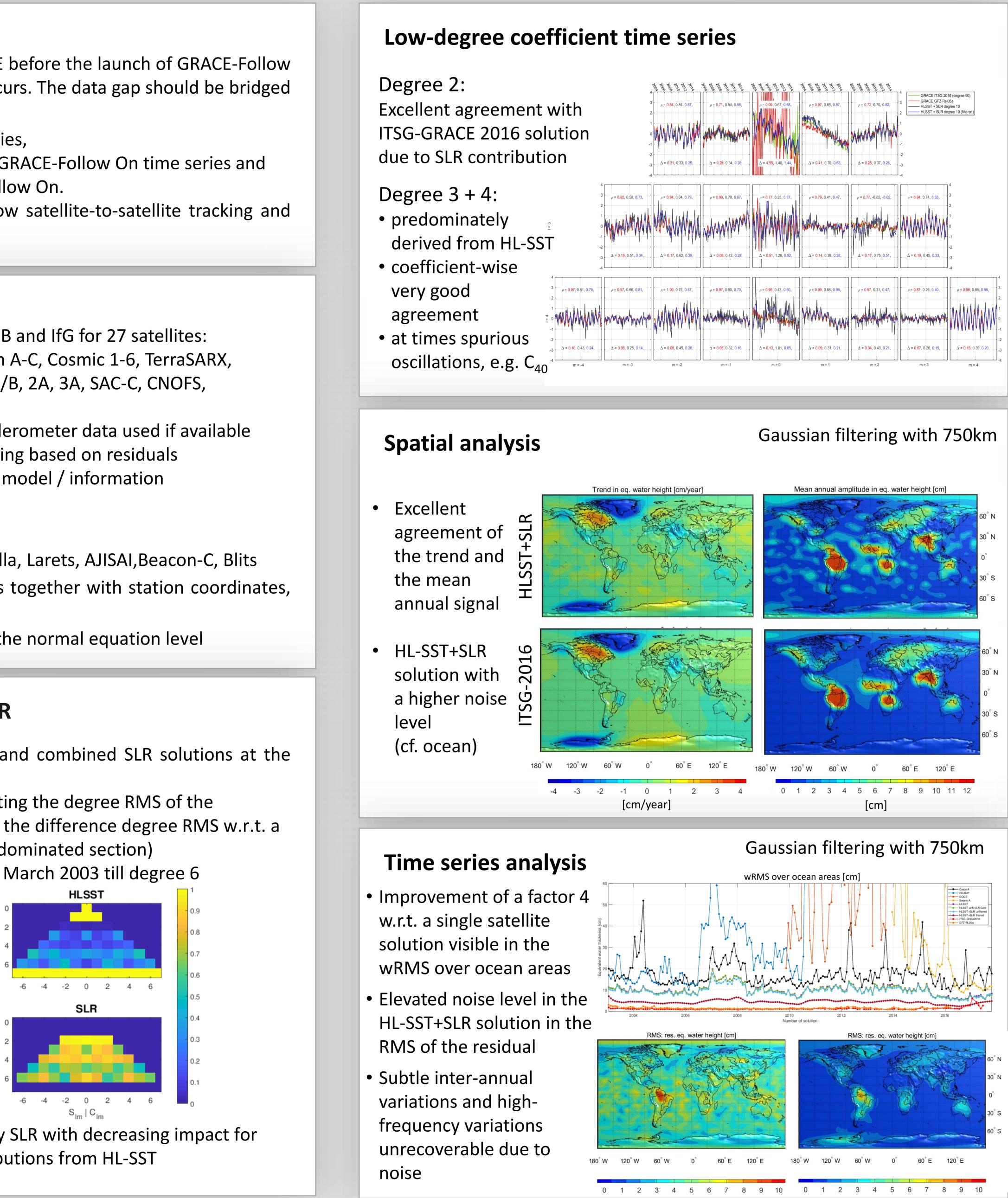
## SLR – Processing

- SLR observations to 9 satellites: Lageos 1/2, LARES, Starlette, Stella, Larets, AJISAI, Beacon-C, Blits
- Estimation of gravity parameters together with station coordinates, ERP, geocenter and range biases
- Combination of SLR solutions at the normal equation level

## **Combination of HL-SST and SLR**

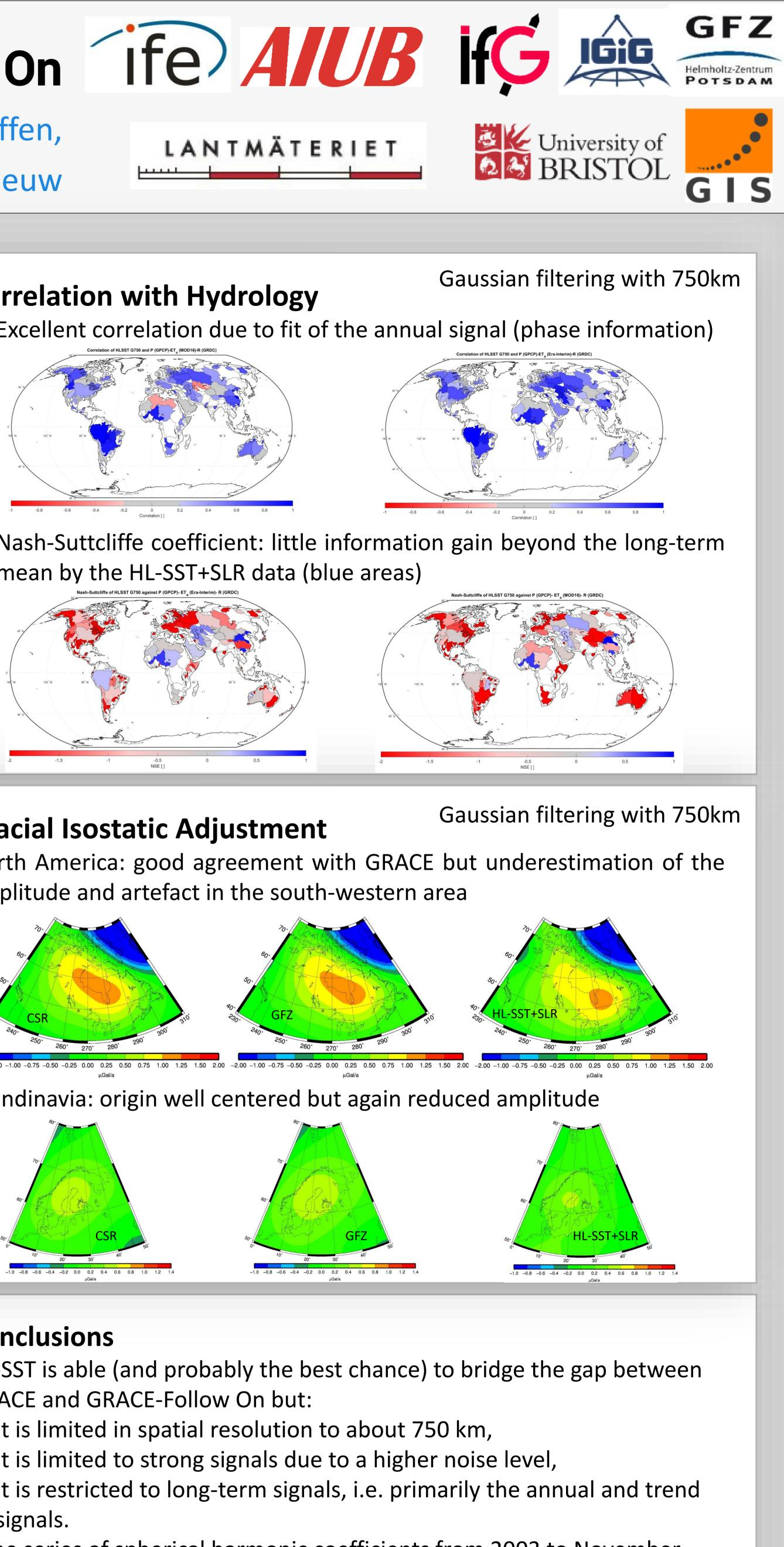
- Combination of combined HL-SST and combined SLR solutions at the normal equation level
- Relative weighting found by calibrating the degree RMS of the estimated standard deviations with the difference degree RMS w.r.t. a static field for degrees > 40 (noise-dominated section)
- Exemplary contribution analysis for March 2003 till degree 6

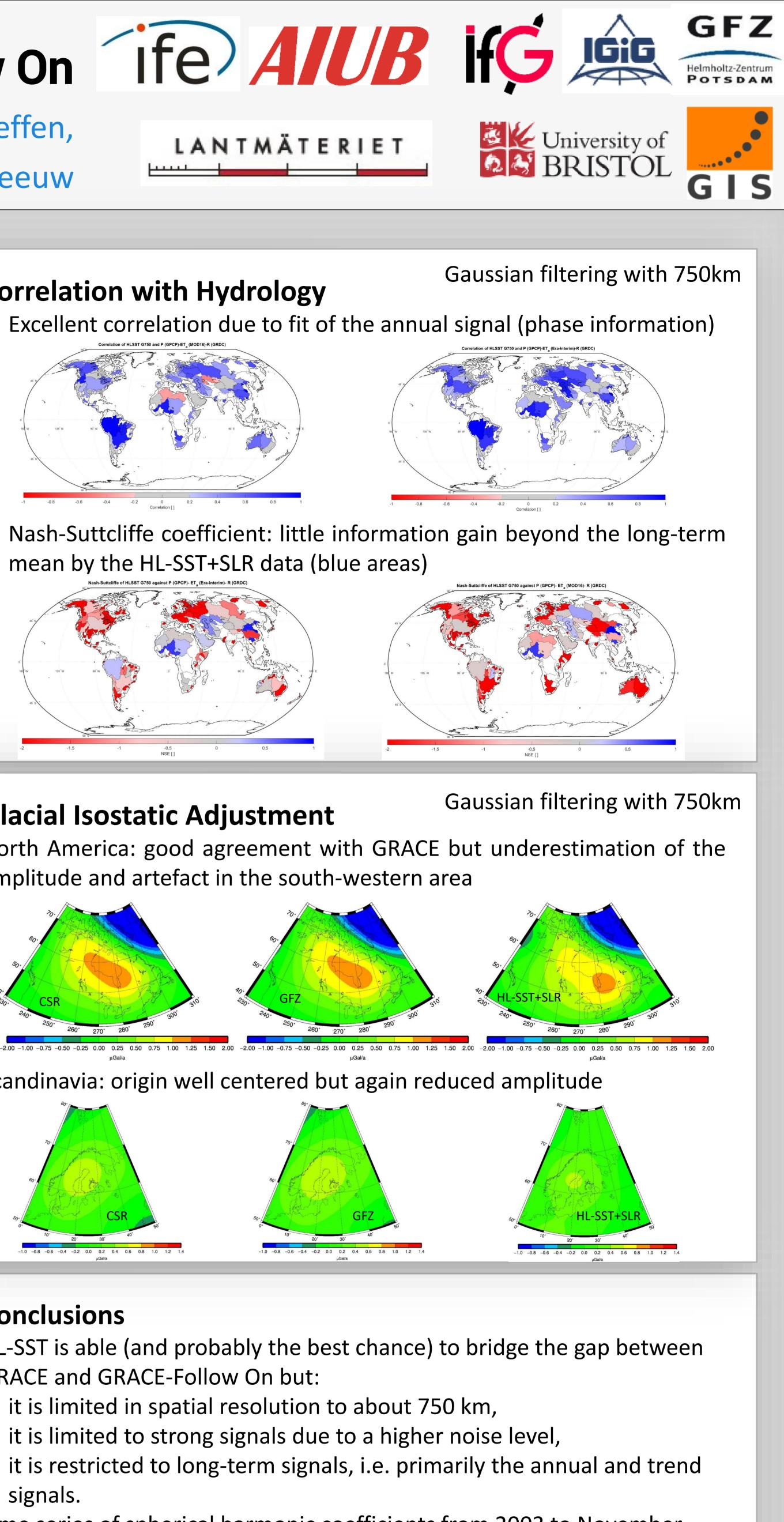


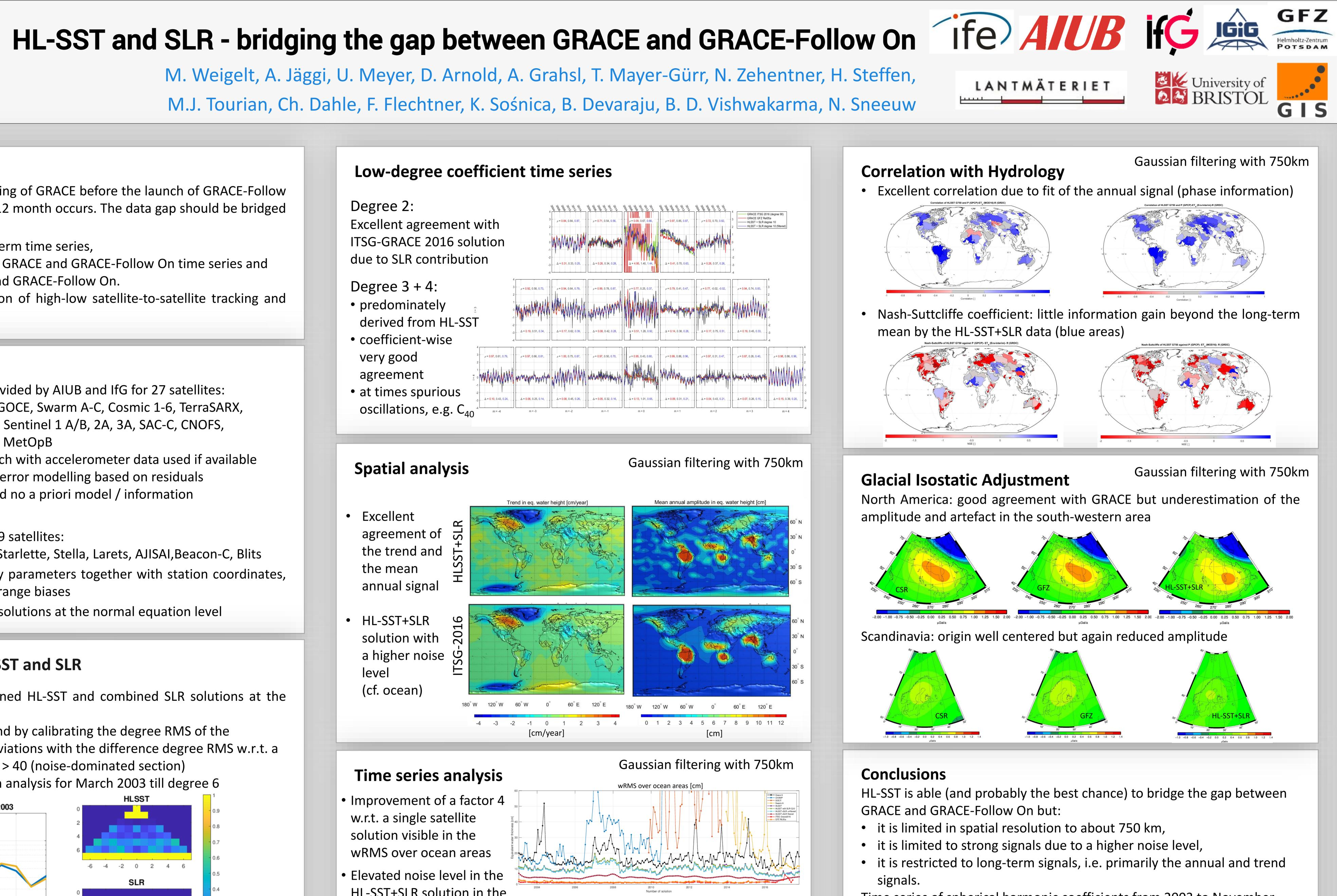


Degree 2 up to 100% determined by SLR with decreasing impact for higher degrees and stronger contributions from HL-SST

# SFB 1128: Relativistic geodesy and gravimetry with quantum sensors







Time series of spherical harmonic coefficients from 2003 to November 2017 is submitted to ICGEM and will be publicly available.

# Acknowledgement

The authors would like to thank the DFG Sonderforschungsbereich (SFB) 1128 Relativistic Geodesy and Gravimetry with Quantum Sensors (geo-Q) for financial support.